# Resilient? Chester County

One community's love / hate relationship with data, tools, and best practices



The vision of Resilient! Chester County is to identify community resilience indicators and the tools and resources needed to affect them to improve the ability of Chester County community members to take meaningful, deliberate action, individually and collectively, to prevent, prepare, protect, mitigate, respond to, and recover from shocks and stresses, including disasters.

# Snapshot

### Pennsylvania

- 67 Counties
- Over 2,500 municipalities

### **Chester County** (Est.)

- 760 Square Miles
- 73 municipalities
- 512,000 population





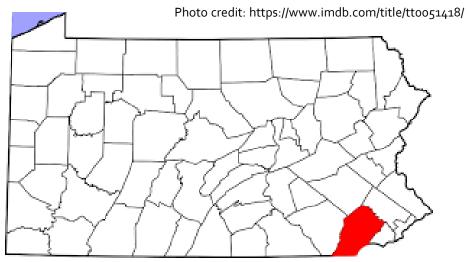


Photo credit: http://midnightinthesquare.com/

Photo credit: https://commons.wikimedia.org/wiki/User:David\_Benbennick

# **Overarching Vision**

### Chester County stakeholders are:

Exploring the *Pillars of Resilience* to identify indicators and develop tools and metrics to inform resilience efforts and investments across all phases and mission areas of disasters.



- Engaging the Whole Community
- Resilience & Relevance: 365 Days a Year
- Data driven, but not data projects

# Importance of Relationships

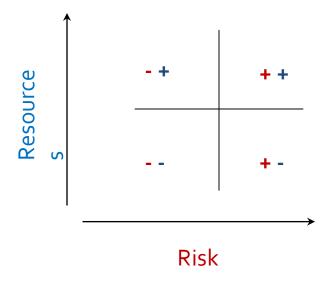
### **Current Stakeholders**

- Academic
- Government
- Human Service Agencies
- Faith Based Partners
- Community Collaborators
- Private Sector





### Risk = Hazard \* (Vulnerability – Resources)



#### Areas of Focus:

- Historical Data
- Need: real or perceived
- Willing Partners

Limit Vulnerability & Increase Resources

### Self-Assessment

#### Based on research:

- How do existing surveys inform work?
- County level data doesn't tell the whole story, it may obscure it

#### Tools:

- Community engagement
- Measurable, but not a competition
- Manageable interventions
  - Time
  - Money
  - Sustainable over time
  - Requires a community champion, but becomes part of how a community functions

#### **Challenges:**

- Project / program driven without consideration for overall collective impact
- Continuing to look for input from the same stakeholders

# Local Data & Projects

Chester County's GIS Open Data Portal: <a href="http://data1-chesco.opendata.arcgis.com/">http://data1-chesco.opendata.arcgis.com/</a>

County Health
Rankings & Roadmaps
Building a Culture of Health, County by County
Chester County #1 Healthiest County in Pennsylvania

Roadmap to Health Information: http://www.healthychesco.org/datareports/

Comprehensive Plan:

http://www.chescoplanning.org/Resources/Data.cfm



2018 Chester County Food Bank Security Assessment: <a href="https://chestercountyfoodbank.org/wp-content/uploads/2018/04/2018-Community-Food-Security-Assessment-Report.pdf">https://chestercountyfoodbank.org/wp-content/uploads/2018/04/2018-Community-Food-Security-Assessment-Report.pdf</a>

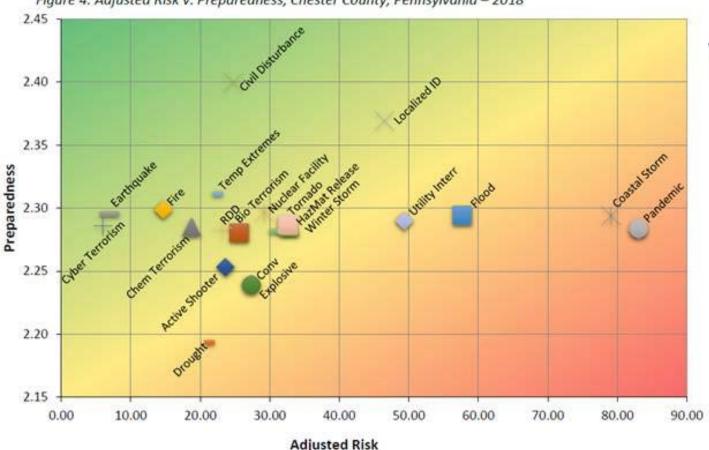


# Regional / State Level

# Public Health Risk Assessment Report for Chester County, Pennsylvania



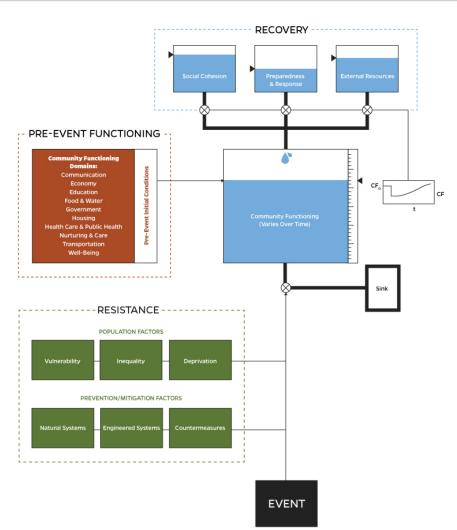
Figure 4. Adjusted Risk v. Preparedness, Chester County, Pennsylvania – 2018





## COPEWELL

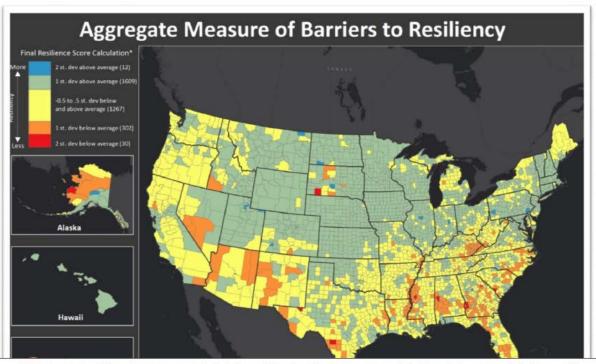
- Looking for a turnkey solution
- Became a pilot community
- Work continues...



# FEMA Technical Assistance: Looking Back & Ahead

Challenges

Benefits



Major contributors to Chester County's high rating include: many civic/social orgs., high median household income, and low population with a disability. This overall calculation weights all 21 indicators equally.

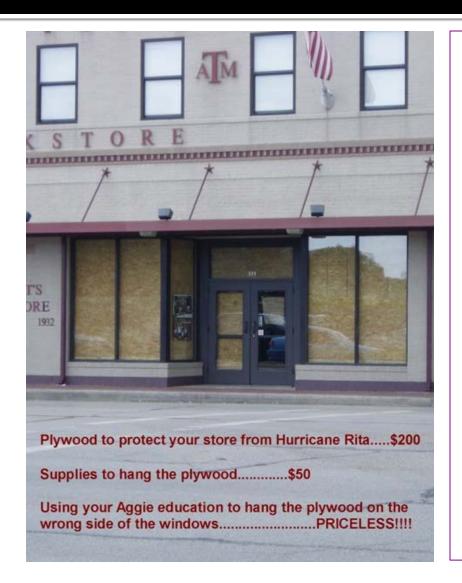
Data Sources - United States Cereius Bureau,
American Community Survey,
County Business Patterns, Bis, ASARB, ESRI

County Business Patterns, Bis, ASARB, ESRI





# Additional Information or Offers to Assist



### Any Questions?

#### Janet Zeis

Community Resilience Coordinator jzeis@chesco.org
610 344-5014

### **Chester County**

- www.chesco.org
- www.facebook.com/CCDES
- @CCDES (Twitter)
- https://vista.today/