


Cedar Rapids: Data and Tools Used in Planning and Carrying Out a Successful Resilience Strategy

Sandi Fowler, Deputy City Manager City of Cedar Rapids, Iowa

2008 Flood Strikes Cedar Rapids

\$5.4 billion in community-wide damage
\$1.064 billion over 10 years for City recovery
More than 10 square miles inundated by floodwaters
14% of the City and 1,126 city blocks impacted
42 tons of flood debris removed









Recovery Priorities Set

People and Housing

18,623 people living in flood-impacted area 10,000 residents displaced 5,900 residential properties damaged

Business Interests

1,360 jobs lost 1,133 commercial properties flooded

Public Buildings

310 City facilities damaged or destroyed Major City facilities destroyed: City Hall Central Fire Station Transit Hub Public Library Animal Control Water Pollution Control Facility







Recovery Planning

River Corridor Reinvestment Plan

Initiated with the Army Corps of Engineers Established Flood Control System boundaries Determined where re-building could occur

Neighborhood Planning Process

Ten neighborhoods defined



Provided a framework for neighborhood recovery

Downtown Revitalization

Building on previous work Demonstrated the value of plans





River North

6.51

Downtown Core

River South

Housing

1,400 properties voluntarily acquired at 107% of pre-flood value
Funded through CDBG and HMGP for \$128M
1,900 structures demolished
900 new homes constructed with incentives provided to homebuyers
2,400 homes repaired and rehabilitated







Housing

Rental housing assistance Housing rehabilitation assistance Interim mortgage assistance Demolition assistance Voluntary acquisition program Personal Possessions Program







Business Recovery

Five year Business Retention: National Average: 55% Cedar Rapids: 82%



More than \$86 Million in assistance provided to over 600 Businesses for Rent, Equipment, Loan Interest supplements, Flood Insurance Jumpstart Program -- \$19 Million Expanded Programs -- \$55.6 Million Steam Buy Down/Conversion -- \$11.5 Million



City Facilities

With more than 310 City facilities flooded, a number of remarkable building recoveries were made.

Central Fire Station: \$20 Million Paramount Theatre: \$36 Million City Services Center: \$36 Million





Public Library: \$45 Million Historic City Hall: \$10 Million Animal Care & Control: \$5 Million



Permanent Flood Control

Cedar Rapids Flood Control System

\$550 Million total project cost (\$750M over 20 yrs)
\$117 Million – Federal US Army Corps of Engineers
\$267 Million – State of Iowa/Sales Tax Growth
\$268 Million – City Bonding



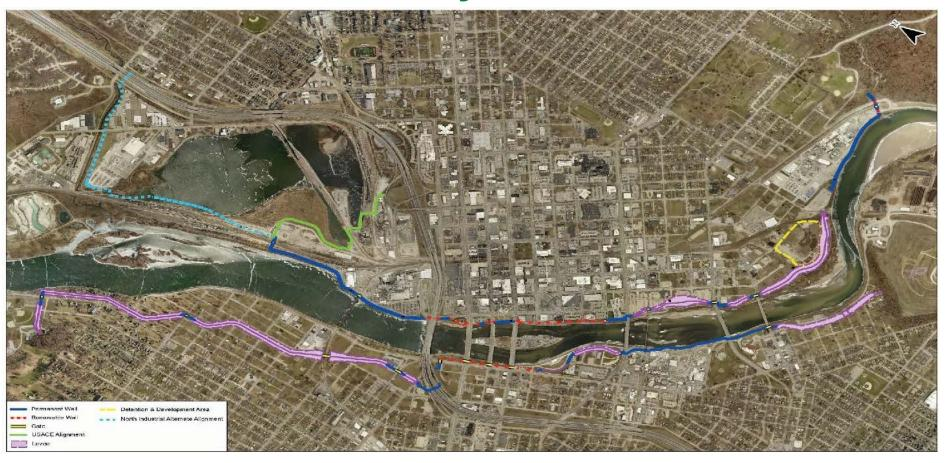
Designed to convey the same water volume as the Flood of 2008, reducing flood risk throughout Cedar Rapids. Consists of a series of floodwalls, levees, gates, and removable walls on both the east and west sides of the river. Community amenities such as trails and greenway space are key components of the system.

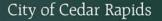







Flood Control System Overview









Presented by:

Sandi Fowler, ICMA-CM

Deputy City Manager s.fowler@cedar-rapids.org (319) 286-5077 www.cedar-rapids.org

